



### State of Louisiana Coastal Monitoring Workgroup Report

**Dubravko Justic and Angelina Freeman** 



### Background

- January 2017 Initial discussions regarding LCMW (Lewitus, Freeman, Justic)
- February 2017 LCMW established

## Workgroup Members

Louisiana Coastal Monitoring Workgroup					
Name	Organization				
Angelina Freeman	Coastal Protection and Restoration Authority of Louisiana				
Dubravko Justic	Louisiana State University				
Alan Lewitus	National Oceanic and Atmospheric Administration				
Rex Caffey	Louisiana State University				
Ehab Meselhe	The Water Institute of the Gulf				
Nancy Rabalais	Louisiana Universities Marine Consortium/Louisiana State University				
Barbara Kleiss	United States Army Corps of Engineers				
Brad Spicer	Louisiana Department of Agriculture and Forestry				
Mark Schexnayder	Louisiana Department of Wildlife & Fisheries				
Robert Twilley	Louisiana Sea Grant				
Amanda Vincent	Louisiana Department of Environmental Quality				
<b>Gregory Steyer</b>	United States Geological Survey				
Kevin Craig	National Oceanic and Atmospheric Administration				

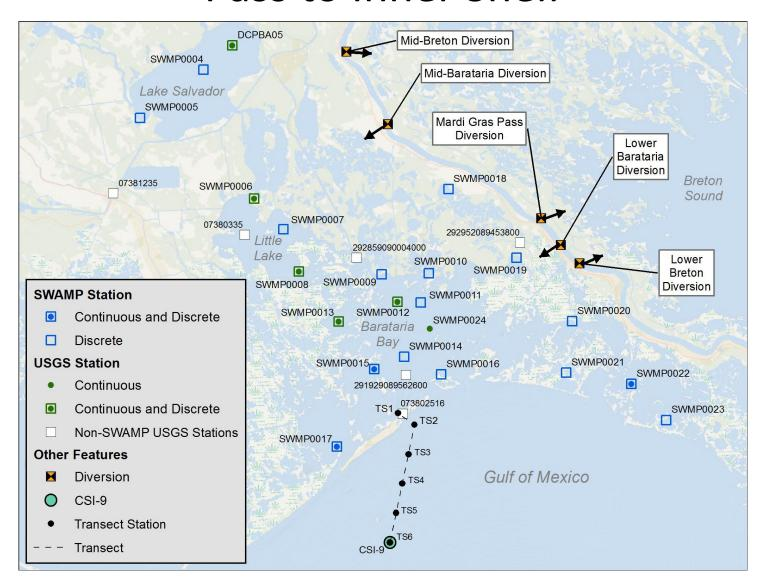
### Workgroup Purpose

Develop a **cooperative** and **sustainable nutrient monitoring program** in Louisiana state coastal waters to complement Gulf-wide nutrient monitoring efforts.

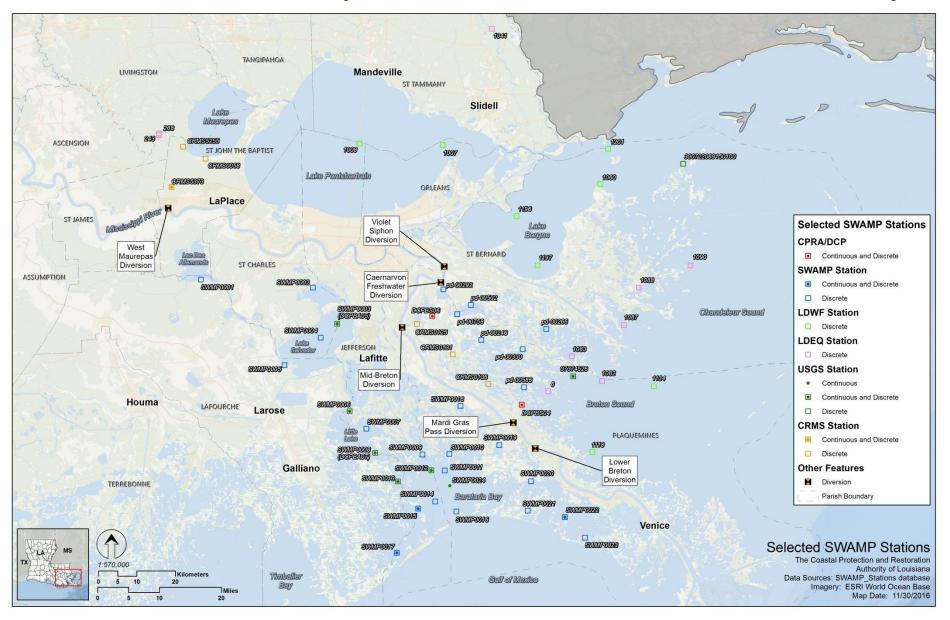
### Workgroup Goals

- Determine data needs/gaps for hypoxia monitoring in Louisiana waters
- Develop proposals to address data needs/gaps that leverage existing data collection efforts and coordinate with monitoring efforts in other Gulf states
- Identify and secure funding for implementation of identified needs


# Priority 1: Monitoring Transect from Barataria Pass to Inner Shelf



### Active and Proposed SWAMP Water Quality



# Priority 1: Monitoring Transect from Barataria Pass to Inner Shelf



### **Proposed Monitoring Parameters**

Monitoring Variable	Location	Sampling Frequency	Sampling Depths	
Nitrogen (NO3, NH4, TN)	TS1, TS2, TS4, and TS6	Monthly (May-Sept) Bimonthly (Oct-Mar)	Surface*, mid, bottom**	
Phosphorus (PO4, TP)	TS1, TS2, TS4, and TS6	Monthly (May-Sept) Bimonthly (Oct-Mar)	Surface, mid, bottom	
Silicate (SiO3)	TS1, TS2, TS4, and TS6	Monthly (May-Sept) Bimonthly (Oct-Mar)	Surface, mid, bottom	
Dissolved Oxygen	TS1, TS2, TS4, and TS6	Monthly (May-Sept) Bimonthly (Oct-Mar)	Surface, mid, bottom	
Temperature	TS1, TS2, TS4, and TS6	Monthly (May-Sept) Bimonthly (Oct-Mar)	Surface, mid, bottom	
Salinity	TS1, TS2, TS4, and TS6	Monthly (May-Sept) Bimonthly (Oct-Mar)	Surface, mid, bottom	
Chlorophyll a	TS1, TS2, TS4, and TS6	Monthly (May-Sept) Bimonthly (Oct-Mar)	Surface, mid, bottom	
TSS	TS1, TS2, TS4, and TS6	Monthly (May-Sept) Bimonthly (Oct-Mar)	Surface, mid, bottom	
рН	TS1, TS2, TS4, and TS6	Monthly (May-Sept) Bimonthly (Oct-Mar)	Surface, mid, bottom	

### Specific Objectives/Benefits

- Capture nutrient transformations, water quality changes, and resulting hypoxia dynamics from nearshore to the core of the hypoxic zone
- Assess the far-field effects of river diversions
- Improve understanding of estuarine-shelf exchanges in NGOM
- Address old (e.g., "outwelling", "wetland hypothesis") and new (e.g., "river-injected estuaries") paradigms in estuarine-coastal coupling

#### Past Activities

- February May 2017 LCMW action plan development
- May 2017 proposal submitted to Natural Resource Damage Assessment (NRDA) – call for Open Ocean Project Ideas (Freeman, Justic, Lewitus, Schexnayder; \$3 million/15 years)
- September 2017 GOMA Gulf Star proposal submitted (Freeman, Justic, Meselhe, Vincent, Blitch; \$100K/2 years)
- November 2017 GOMA Gulf Star proposal Awarded (Freeman, Justic, Meselhe, Vincent, Blitch; \$50K/2 years)

#### **Current Activities**

- Working to fund the full transect monitoring proposal (\$300K yr/15 years)
- Awaiting decision on our submitted project (Water Quality Offshore Monitoring Transect) in response to the Natural Resource Damage Assessment (NRDA) – call for Open Ocean Project Ideas
- Identifying potential funding sources and developing a plan to secure funding for the full transect monitoring proposal

### **Funding of LCMW Transect Proposal**

Funding Source	Allocation	Total Amount Available	LCMW Transect Stations	Annual \$ Toward Transect	Timeframe	Status
runding Source	Anocation	Available		Hansect	Tillellallle	Status
Gulf of Mexico Alliance	Gulf Star	\$650,000	TS1, TS2, TS4, TS6	\$25,000	2 years	Secured
Natural Resources Damage Assessment (State of LA)	Monitoring and Adaptive Management Nutrient Reduction (nonpoint source)	\$225,000,000	CSI-9	\$50,000	15 years	Potential
Natural Resources Damage Assessment (Open Ocean)	Monitoring and Adaptive Management	\$200,000,000		\$200,000	15 years 15 years	Proposal in review  Potential
NOAA			T2-T6	\$10,000	·	Potential
RESTORE Act	Adaptive Management		TSI-1, TS-2 (?)	\$40,000	15 years	Potential
National Fish and Wildlife Foundation	Diversions and Barrier Islands Adaptive Management (CPRA)	\$1,272,000,000			15 years	Potential Potential
Baton Rouge Area Foundation	,			\$50,000	•	Potential
CPRA Project-Specific	Mid-Barataria Diversion Pre-Project Monitoring/Adaptive Management	\$1,000,000	TS1-TS6, CSI-9 (turbidity)	\$60,000	6-7 years	Potential